North Slope Recreation Area **Recreational Access Plan** Public Meeting Tuesday, June 10

Colorado Springs Utilities It's how we're all connected

We come







Project Description & Timeline

This project involves a comprehensive analysis of existing public recreational access within the North Slope Recreation Area (NSRA). It will evaluate current trail systems and access points, providing recommendations to enhance recreational opportunities while maintaining alignment with infrastructure protection, public safety, and long-term sustainability goals. The project will explore and develop alternatives for improved public access that minimize adverse impacts on existing utility operations, critical infrastructure, drinking water sources, natural resources, and the overall recreational experience. Emphasis will be placed on balancing public use with the preservation of essential services and environmental integrity.

Summer/Fall/ **Winter 2024**

Data Collection Ċ Analysis

- Initiate Project
- Technical Team
- Existing Conditions Analysis
- Desired Futures





North Slope Recreation Area Recreational Access Plan

Spring/Summer Fall/Winter 2025-2026 2026 Draft Report **Final Report** • Final Recommendations

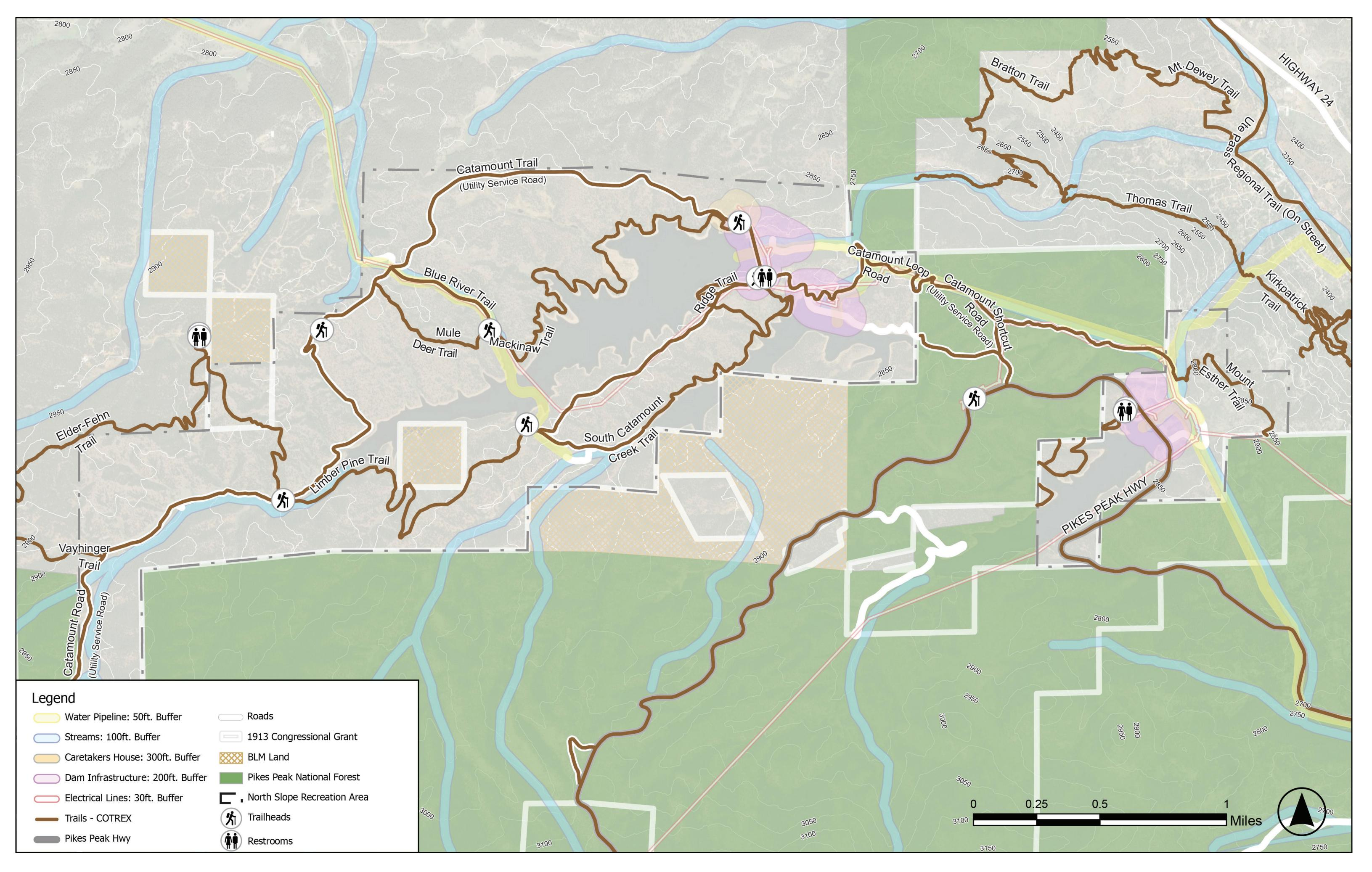
 Launch Implementation and Ongoing Coordination Efforts







Existing Conditions Overview



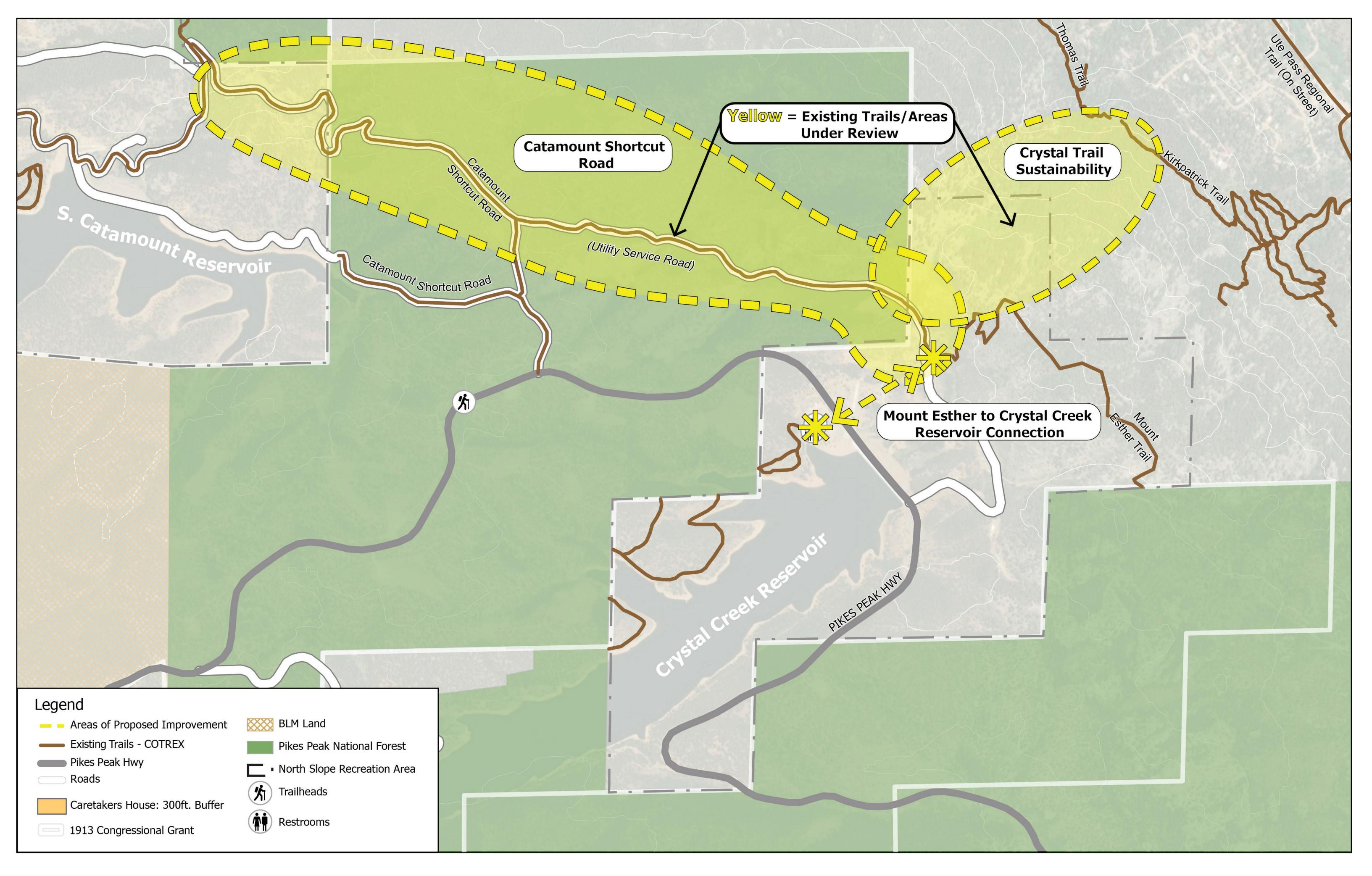
Colorado Springs Utilities It's how we're all connected







Areas of Focus - Crystal



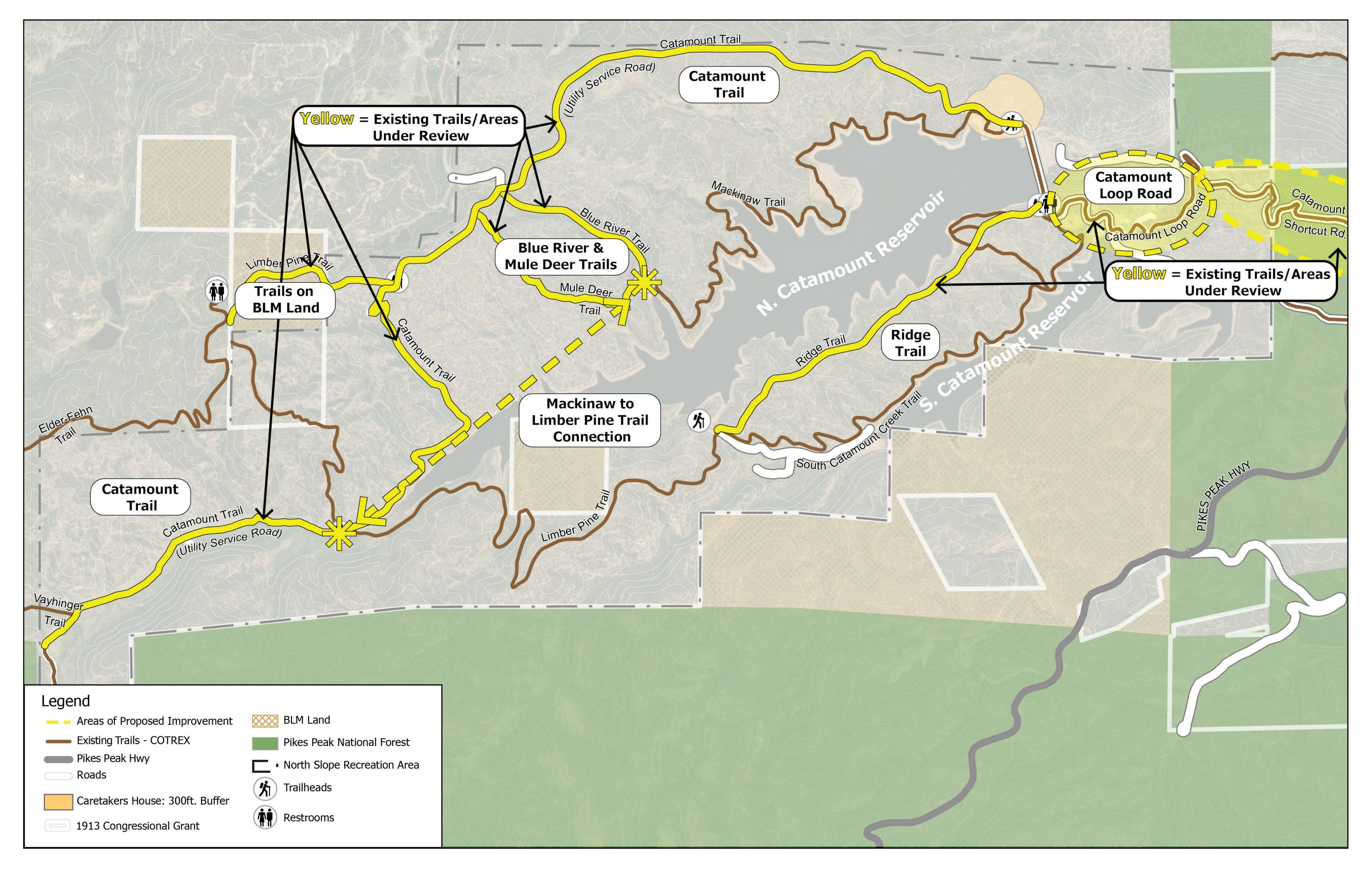








Areas of Focus - Catamounts











Goals & Decision Making Criteria

Project Goals:

- Enhance security measures and strengthen infrastructure protection to safeguard critical assets.
- Develop and enforce clear rules, regulations, and procedures to ensure the safety of the public, staff, and infrastructure.
- Support public recreational access that aligns with Colorado Springs Utilities' core operations and are financially and environmentally sustainable.
- Ensure adequate resource allocation for the sustainable management of the North Slope Recreation Area (NSRA), now and into the future.



Draft Evaluation Criteria:

- roads
- infrastructure
- existing conflicts
- and permitting
- recreation access
- and maintenance
- Estimated cost

North Slope Recreation Area Recreational Access Plan

Potential for relocation of trails off service

Potential to move trails away from utility

Potential to improve or avoid areas with

Consider necessary partner coordination

Opportunity for improved or additional

Opportunity for improved trail sustainability







Next Steps

Virtual Public Meeting: Thursday, June 12 **Recreation Survey:** Spring 2025 - Summer 2025 Link: CSUrec.org/online Next In Person & Virtual Public Meetings: October 2025 Visit Website for Further Information Link: csu.org/NSRAreview



Phone #: 719-668-7765 Email: engage@csu.org





